



hiking routes through the Province of Zaragoza

















PUBLISHED BY

The Zaragoza Council Tourist Board Plaza de España, 2. 50071 Zaragoza Phone: +34 976 212 032 turismo@dpz.es www.zaragozalaprovincia.es



PRODUCTION

Comunicación y Medios de Aragón, S.L. (Aragón Communication and Media S.L.) Hernán Cortés, 37. 50005 Zaragoza Phone: 976 700 400

TEXT, GRAPHICS AND PHOTOGRAPHY

Taken from Civitur - Cinco Villas, Tierras del Moncayo, Paths of Aragón, The Tourist Board Santiago Cabello, Amado Martínez, Javier San Román and Absolut Media Archives.

Translations: Imagine English

DESIGN AND EDITING Comunicación y Medios de Aragón, S.L. // Laura Monesma

PRINTED BY ISAC Artes Gráficas (ISAC Graphic Arts)

LEGAL DEPOSIT

Z-4579-2008

INDEX

PRE-PYRENEES AND CINCO VILLAS

01. Malpaso Path → Santo Domingo	2
02. Val de Castellar → Castejón de Valdejasa	4
03 Layana → Los Bañales → Biota	6
04. Piedratajada $ ightarrow$ Los Aguarales de Valpalma	8
05. Biel \rightarrow Pool Pigalo	10
06. Sos del Rey Católico $ ightarrow$ Roita Castle	13

MONCAYO

07. Moncayo Peak Route	16
08. Tarazonica Green Route and Malón Water Museum	20
09. Tabuenca → Bollón	22
10. Ambel $ ightarrow$ Maleján $ ightarrow$ Borja	24
11. From Alcalá de Moncayo to Añón through the Morana Valley	27

ARANDA / JALÓN / JILOCA

12. Calcena $ ightarrow$ San Cristóbal Hermitage 3	30
13. Sierra de Vicor, ascent to Rayo Peak	33
 Jaraba Sanctuary and La Dehesa viewpoint 	37
15. La Requijada Waterfall	39
16. Aldehuela de Liestos $ ightarrow$ Cimballa	41

CARIÑENA / DAROCA / BELCHITE

 Pool de Los Chorros (lagoon) in Belchite 	44
18. The Surroundings of Moyuela	46
19. The Surroundings of Villanueva de Huerva	49
20. Valhondo de Aladrén Ravine	52
 The Villafeliche Gunpowder Route 	54

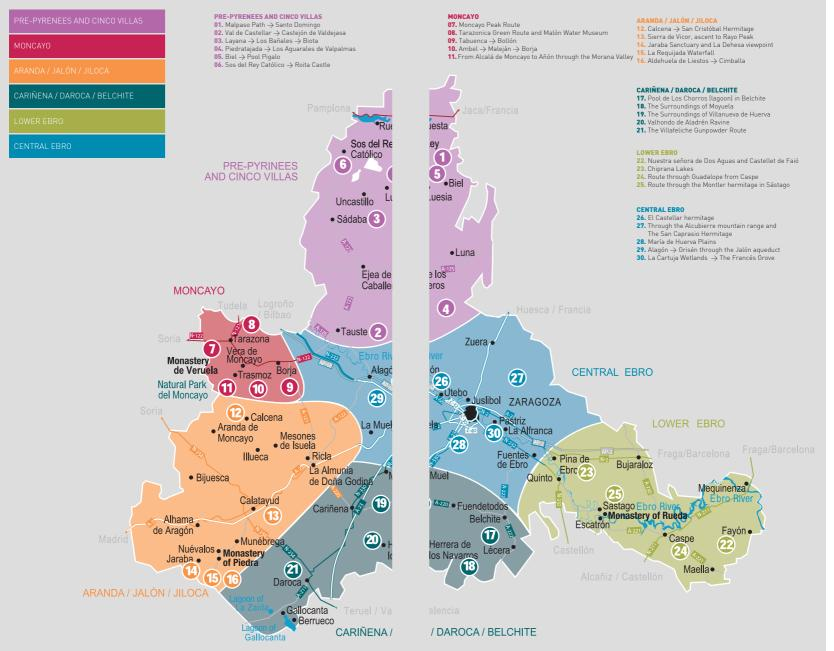
LOWER EBRO

22. Nuestra Señora de Dos Aguas and Castellet de Faió	56
23. Chiprana Lakes	60
 Route through Guadalope from Caspe 	63
25. Route through the Montler hermitage in Sástago	66

CENTRAL EBRO

26. El Castellar hermitage	69
27. Through the Alcubierre mountain range and The San	
Caprasio Hermitage	72
 María de Huerva Plains 	75
29. Alagón $ ightarrow$ Grisén through the Jalón aqueduct	77
30. La Cartuja Wetlands → The Francés Grove	80

MAP OF PROVINCE



83



→ PRE-PYRENEES AND CINCO VILLAS MONCAYO ARANDA / JALÓN / JILOCA CARIÑENA / DAROCA / BELCHITE LOWER EBRO CENTRAL EBRO

MALPASO PATH → SANTO DOMINGO

→ Duration Two and a half-hours.

Recommended time of the year Anytime, although the autumn mushroom season is highly recommended.

→ Difficulty

Medium, due to the unevenness along its 8,5 kilometres of length.



MURILLO DE GÁLLEGO

Electricity Museum Flour Mill. Ctra. Francia, s/n Phone 976 437 246 / 976 441 114 / 686 031 868

RUESTA Nature Interpretation Workshop Urriés Phone 948 398 082

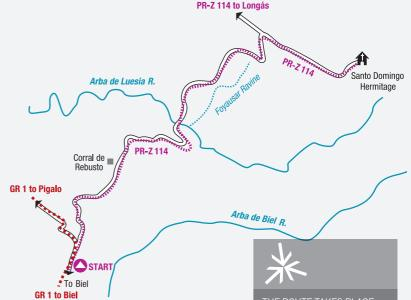
SALVATIERRA DE ESCA

Santa Ana Ethnology Museum Fernando el Católico, nº 2 Phone 948 887 000

SÁDABA Hospedería de Sádaba Restaurant Mayor, 18 Phone 976 675 377 The itinerary of the Malpaso path to the mountains and the Santo Domingo Hermitage begins at the GR1 (Great Route), in its stretch from Biel to Pozo de Pigalo. The GR1 finishes at the Erica La Fosa Pass, crossing paths with Santo Domingo to Luesia and from Biel to Pozo Pigalo, through the socalled Embite Ravine.

Later, we continue the route through the firewall, to follow a beautiful path flanked by woods. Said route leads us to the «Corral de Regusto» path, some 300 metres away, to descend first to the corral prairie and then, amongst pine woods, until reaching a very good track alongside The Arba River in Luesia.

On the left, continuing along the path for about 300 metres, then leaving the track at Foyausar Ravine we follow the left bank going deep into the poplar woods leading to a pinewood. Half way through our ascent we cross a track and continue along the path, near to the ravine, until coming out in front of another track which offers a fantastic view of the Santo Domingo Mountain Range.



Taking the El Portillo direction, there is a paved road along its last stretch with a strong slope connecting with the Camino de Longás. After reaching the Santo Domingo Mountain Range, we continue along the access track to the hermitage, later taking the path, which leads us to the hermitage, this way avoiding the transport road. Once there, an altitude of 1525 metres, a magnificent view of the Sierra, Monte Fayanás, Paco de Rebusto, Lisán, amongst others can be contemplated. THE ROUTE TAKES PLACE THROUGH PINEWOODS AND BEAUTIFUL OAK GROVES. THERE ARE ALSO HOLM OAKS, BEECH WOODS AND HOLLY. THIS IS A CHARMING ROUTE, FINISHING UP ON A HILL, WHERE ONE FINDS THE HERMITAGE. AND FROM WHERE A WONDERFUL VIEW OF THE RANGE TOGETHER WITH THE MOUNTAIN OF BIEL CAN BE ENJOYED. AS YOU WALK YOU CAN FIND OLD CORRALS AND COAL YARDS. IN AUTUMN. DIFFERENT KINDS OF MUSHROOMS ARE TO BE FOUND.

3

VAL DE CASTELLAR → CASTEJÓN DE VALDEJASA

→ Duration

Three hours and fifteen minutes.

→ Difficulty Low.

Recommended time of the year All year.



TAUSTE

Tourist Office Pza. España, 1 Phone 976 854 950 www.tauste.es

San Antón Church Pza. San Antón Phone 976 854 950 / 976 854 968

EJEA DE LOS CABALLEROS El Bolaso Restaurant Ctra. Gallur-Sangüesa, km 46 Phone 976 668 030

TAUSTE El Torreón Restaurant Obispo Conget, 26 Phone 976 859 331 This route, Val de Castellar, Puy-Oliva and Valdeuquendo begins from the Castejón de Valdejasa pass, along the natural path leading to the local cemetery. Slowly, the route ascends following the Val de Castellar, in front of the country house. The first important

> find a fork, here, the exit to the turnoff PR-Z 109, Valdecarro direction is to be taken. We continue to the left via Val de los Aceres and Puy-Oliva.

> crossing during the route is La

Buitrera, distant 1.3 kilometres,

As we reach the 3.5-kilometre we

The path continues ascending giving us magnificent views. We arrive at another crossing: at Cubitar Verde, via the old Saragossan way and, a little further, along the edge towards the Caseta de Salmorrejo refuge. Amongst pinewoods we cover the last stretch of the route, where we can stop off at the cabin.

After resting, we return to Castejón de Valdejasa. To do so we must come back via the same route, but this time taking the Puy-Oliva and Valdeuquendo direction, where we will able to contemplate a magnificent specimen of holm oak. After which we cross the Puy-Oliva corral and take the turn-off to El Paco hill. → PRE-PYRENEES AND CINCO VILLAS MONCAYO ARANDA / JALÓN / JILOCA CARIÑENA / DAROCA / BELCHITE LOWER EBRO CENTRAL EBRO



Now the itinerary carries on along the route signalled as BTT «Circuito de Sora». The descent takes place after a pronounced sharp bend, with a steep slope. Finally the route continues descending until reaching Valdeuquendo, where the silhouette of Castejón de Valdejasa can be made out. Although one has to continue until a little further and connect with the Val de Cantales road (PR-Z 108), crossing the Paraje de la Fuente Vieja, thus ending the route at the road next to Castejón. ALONG ITS THIRTEEN KILOMETRES, THE VAL DE CASTELLAR ROUTE OFFERS THE VISITOR A SUPERB VIEW OF CENTENARIAN WOODS. THIS OLD ROUTE, FORGOTTEN BY DAILY TRAFFIC, IS THE OLD PATH THAT FROM ZARAGOZA, WHICH CONNECTED WITH CASTEJÓN DE VALDEJASA. THE ROUTE CAN BE DONE ON FOOT, BY BICYCLE OR ON HORSEBACK.



→ PRE-PYRENEES AND CINCO VILLAS MONCAYO ARANDA / JALÓN / JILOCA CARIÑENA / DAROCA / BELCHITE LOWER EBRO CENTRAL EBRO

LAYANA→ LOS BAÑALES →BIOTA

→ Duration One hour and forty five minutes.

→ Difficulty

Low.

→ Recommended time of the year

All year round, although spring offers beautiful images of the setting, especially those of the Roman remains of Los Bañales.



SÁDABA

Tourist Office Pza.Aragón 1 Phone 976 675 055 / 699 425 834 www.sadaba.es

UNCASTILLO

Tourist Office C/ Ramón y Cajal, 2 Phone 976 679 061 www.uncastillo.es

BIOTA

Biota Parish Museum Pza. España, nº 9 Phone 976 670 077

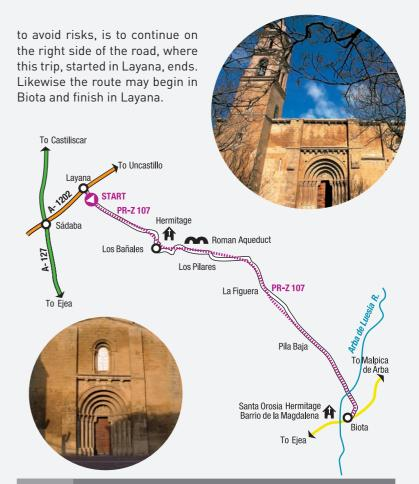
UNCASTILLO

Tower Museum Peña Ayllón Phone 976 679 121 / 651 055 225 www.fundacionuncastillo.com

The itinerary, 7 kilometres, begins in the municipality of Layana, in Los Bañales Street to be precise. As a reference you can take the old school buildings -a bar nowadays- The main facade of the building is the beginning of the path leading to the Roman remains, which give the name of the route. 1,5 kilometres later the remains are reached, first the Forum and then, further on, the hot baths, continuing through a forest path we arrive at a number of great columns that once belonged to the Roman aqueduct.

The path continues Southeast, through low-lying, sandstone mountains typical of the area. Forming capricious shapes 4 kilometres along the route we reach the town of Biota, where the silhouette of the Condes de Aranda palace-fortress, currently being restored, stands out.

After crossing some stockbreeding lands, the path descends until the Arba de Luesia riverbed. If the bed is dry one can continue until the centre of Biota village, although the best option,





7

THE SUCCESSIVE CONCENTRATION OF THE FARMING PLOTS MEANS THAT SOMETIMES, THE MARKS OF THE EXISTING ROUTE DISAPPEAR. THEREFORE, ONE SHOULD ALWAYS FOLLOW A SOUTHEAST DIRECTION \tilde{N} TRAVELLING TOWARDS THE PALACE-CASTLE OF BIOTA \tilde{N} OR TAKE A NORTHEAST DIRECTION WHEN GOING FROM BIOTA TO LAYANA.



→ PRE-PYRENEES AND CINCO VILLAS MONCAYO ARANDA / JALÓN / JILOCA CARIÑENA / DAROCA / BELCHITE LOWER EBRO CENTRAL EBRO

PIEDRATAJADA→ LOS AGUARALES DE VALPALMAS

→ Duration Two hours and fifteen minutes.

- → Difficulty Low.
- Recommended time of the year All year round, autumn or spring being the most beautiful.



EJEA DE LOS CABALLEROS

Municipal Tourist Office Paseo del Muro nº 2 duplicado-bajo Phone 976 664 100

Apiculture and Workshop Museum Ctra. de Rivas, km. 0,600 Phone 976 661 439 www.abejasprepirineo.com

VALPALMAS

Ramón y Cajal Centre Pza. de Santiago Ramón y Cajal, s/n Phone 976 691 422 / 976 687 052 www.valpalmas.org

LUNA

Finca El Regano Restaurant Fca. El Regano, s/n Phone 976 689 024 www.elregano.com We will start our route from Piedratajada, next to the Social Centre, where we take the street leading North until reaching the sign indicating the route to be followed, which in its first stretch is in a good state.

We cross extensive farming lands as we ascend, little by little, until reaching a well signed crossing where we turn right. Some metres ahead, left again, descending to wider track. We walk on through farming lands in a Northerly direction until we reach some isolated hills, easily identifiable.

Upon arriving we will see, to the left, Los Aguarales, a singular and unique natural setting in Aragón. The descent passes through a small, not clearly defined, however, well marked path. Given the setting a stop-off is order of the day allowing us to carefully observe the scenery.

We continue the route along a track used by vehicles, 200 metres on, on the right side, a path commences, which offers magnificent views of la Val river, livestock birthing huts are also to be seen.





9

LOS AGUARALES DE VALPALMAS ARE NATURALLY FORMED, STRANGE AND CAPRICIOUS. HAVING THEIR ORIGIN IN THE EFFECT OF WATER ON THE CLAY AND SANDY SOIL IN THIS WAY CREATING AMUSING SHAPES. THE RESULT: A LANDSCAPE OF FURROWS, CONCAVES, MOUNDS RECESSES AND PINNACLES. AN AREA OF GREAT INTEREST FOR GEOLOGICAL SPECIALISTS IN THE MORPHOGENETIC EVOLUTION OF THE CENTRAL DEPRESSION OF THE EBRO. IN VALPALMAS, THE RAMÓN Y CAJAL MUSEUM, THE SCIENTIST SPENT HIS CHILDHOOD IN THIS LOCALITY MAY BE VISITED.



BIEL→POOL PIGALO

→ Duration Three and a half-hours.

→ Difficulty

Medium, due to the unevenness of the route.

ightarrow Recommended time of the year

All year round, although in autumn the views are magnificent, and the mountains are dotted with mushrooms.



SANTA EULALIA DE GÁLLEGO Tourist Office City Hall Phone 974 342 033

UNCASTILLO

The Pre-Pyrenées Religious Art Centre. San Martín de Tours Chruch C/ Santiago Phone 976 679 061 www.territoriomuseo.es

BIEL El Caserío Restaurant Mayor, 17 Phone 976 669 083



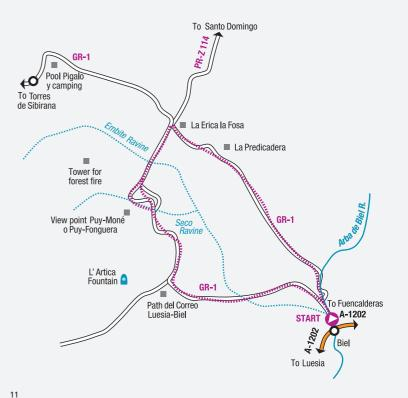
→ PRE-PYRENEES AND CINCO VILLAS MONCAYO ARANDA / JALÓN / JILOCA CARIÑENA / DAROCA / BELCHITE LOWER EBRO CENTRAL EBRO


Starting off from Biel, from behind the village houses, next to a river, which we cross to follow the marks of the GR1. They guide us along a path named «Senda del Correo» which we ascend, magnificent views of the village are offered. And as we rise towards El Collado de Correo (1162 metres), along said track we can appreciate the wonderful views behind us of The Mallos de Riglos.

Once the Val de Biel is passed, the path turns stony and steep, meaning we must be especially careful until reaching the hill. From there we take a forest track to the right of the river. Looking below we can contemplate beech woods and The L'Artica Fountain, a visit of peace and quiet for another day.

Those who wish to visit The L'Artica Fountain can look for traces of the path and descend through beech woods, bearing in mind that later we must go up along the stony path on the right which leads us to the Puy-Moné viewpoint (1302 m). We continue following the initial itinerary, unless you want to go up to the magnificent watchtower taking a short cut via the Cabo Val o La Fraga paths.

The ascent to this wonderful viewpoint is highly recommended as it offers impressive views of the Santo Domingo mountain range with the Pyrenees in the background (Aspe, Bisaurín, amongst others). Whether going up to the viewpoint or taking the path below, the road converges leading us to the Mal Paso area, a place where on rainy, snowy or icy days we should be especially careful. The path leads to a firewall at a spot called La Erica la Fosa, from where some other options are available. One of them being





to follow the marks on the left, which lead us to the campsite and to Pozo Pigalo through spectacular beech woods with exuberant vegetation.

Our steps could also lead us to the Santo Domingo mountain range, along a pleasant path, crossing beech and pine woods, with a considerable slope to reach the Santo Domingo hermitage (1505 m). Not taking any of these options we walk on to Biel through the Embite ravine.

The descent through the ravine will take place through holm oak, oak, pine and holly woods until a forest track where we will take the right side (Southeast). The whole of this path is also covered by the GR1, so we won't have any problem to follow the track, which after passing through pools and eroded banks will take us again to the village of Biel.



SOS DEL REY CATÓLICO →ROITA CASTLE

→ Duration Three hours (one way)

→ Difficulty Medium.

\rightarrow Recommended time of the year

All year round, although given the difficulty of the route good weather is preferable.



Sos DEL REY CATÓLICO Sada Palace Information Department Pza. de la Hispanidad, 1 Phone 948 888 270 / 948 888 524 www.sosdelreycatolico.com

Fernando el Católico and his era Centre Sada Palace Phone 948 888 524 www.territoriomuseo.es

UNCASTILLO Coldness Museum

C/ Roncesvalles, 42 Phone 976 679 210 SOS DEL REY CATÓLICO As Bruixas Restaurant

Mayor 25 Phone 948 888 415 www.asbruixas.com → PRE-PYRENEES AND CINCO VILLAS MONCAYO ARANDA / JALÓN / JILOCA CARIÑENA / DAROCA / BELCHITE LOWER EBRO CENTRAL EBRO

This route of 10,5 kilometres begins at the crossing of the Sos road in direction to the Parador Nacional (State-run hotel). Just in front of the road one finds a stony path which descends to the Convent of Valentuñana.

After reaching Las Fuentes ravine, a few metres from the convent, one continues along a forest track on the right, crossing the ravine in a Westerly direction. From this point on, we always follow the forest track, which is in very good state, leaving aside the secondary paths on both sides.

The route descends until the ravine, be careful when crossing as there is a strong current. On seeing the fence that crosses, one has to find the metal gate, which allows us to pass. We take the track for a few metres more, which we then abandon to continue the path along the river.

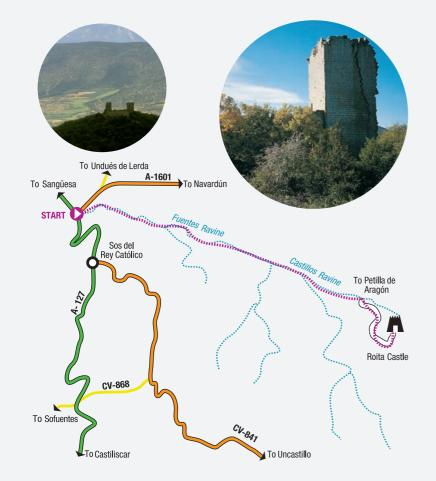
Up we go zigzagging, avoiding the uneven terrain, to come out once more onto the forest track. A few metres later another fence, this time without a gate.


From this moment, the path switches between a forest track


and stretches of the old route, although attention needs to be paid to the crossings, they are well marked.

The path still maintains stretches of the historic route and is stony in some parts, making for a more comfortable walk. The silhouette of the Riota castle follows us, as we arrive at a wider forest track, near a hill that leads to Petilla de Aragón. Here, we leave the GR1 and continue to the right ascending and coming closer to the ruins of the fortress.

The last metres of the route ascend to the Roita Castle remains, where one can observe magnificent views of the medieval fortress.









LOCATED ABOUT 10 SOS DEL REY CATÓLICO, RAVINE. CLOSE TO THE MUNICIPALITY OF PETILLA DE ARAGÓN IN NAVARRA. THE CASTLE WAS BUILT DURING THE REIGN OF SANCHO III EL A DEFENSIVE ENCLAVE **DURING THE WAR** BETWEEN PAMPLONA AND THE COUNTY OF ARAGÓN. ITS PHYSIOGNOMY AND SITE ARE SPECTACULAR, AND THE CASTLE IS ONE OF THE MAIN ATTRACTIONS ALONG THIS ROUTE. KEEP IN MIND THAT THERE ARE NO SPRINGS AND THE ROUTE IS A LONG ONE, SO CARRY PLENTY OF DRINKING WATER.

MORE LEISURE

PRE-PYRENEES AND CINCO VILLAS

Anea Tiempo Libre

Leisure and free time activities. C/ José Sinués Urbiola, 12 bajos 50600 Ejea de los Caballeros Phone 976 667 796 / 647 706 860

Racing Park

Leisure and motor Complex (karts, supermotard, enduro cross, paint ball, trial exhibitions, tuning competitions). C/ Mesón Nuevo, 7, 3° 50600 Ejea de los Caballeros Phone 609 665 920

Segiatur

Tourist environmental and leisure programmes.

C/ Bomberos, s/n, 50600 Ejea de los Caballeros Phone 976 661 157 / 659 005 935 www.segiatur.com

Rutas Turísticas Andurriales

Tourist four-wheel-drive routes. C/ Gallur, 1 50600 Ejea de los Caballeros Phone 976 662 095 / 691 321 429 www.andurriales.com

Caballos de Martincho

Basic horse riding. Adapted horse riding for disabled riders. Sport Horse riding and for the elderly; cultural and pedagogical activities.

Plaza Mayor, 1 (Farasdués) 50619 Ejea de los Caballeros, Phone 618 568 924 www.fundacionfarasdues.org

UR

Rafting, kayak, canoeing, hidrospeed, canyoning and hiking and climbing. Rodad N-A132

50808 Murillo de Gállego Phone 974 38 30 48 www.urpirineos.es

Verticalia

Morning and evening canopying, bungee jumping, rafting, canoeing, climbing and archery. Road N-A132 50808 Murillo de Gállego Phone649 91 20 45 www.verticalia.es

Caroc

Rafting, canoeing, hidrospeed, canyoning and hiking. Road N-A132, 50808 Muritto de Gállego, Phone 974 38 31 52 / 974 356 437 www.carocaventura.com

Evasión Grupo Explora

Rafting, kayaking, canyoning, hidrospeed, bungee jumping, paintball, hiking, climbing, canoping and quads. Road N-A-132 50808 Murillo de Gállego Phone 974 23 28 12 / 974 383 022 www.gruppexplora.com

Natura

Rafting, canoeing, hidrospeed, caryoning and hiking. Road N-A132 50808 Murillo de Gallego Phone 948 13 49 41 www.nattura.com

Paintball Murillo Paintball and Nature activities.

Road N-240 50808 Murillo de Gállego Phone 637 71 57 03 www.paintballmurillo.com

MONCAYO

Moncavo Aventura

Paintball, mountain biking, hiking, flying fox. Alcalá de Moncayo Phone 690 014 744

Centro Ecuestre "Campo Alegre"

Horse riding walks and routes, horse riding courses, horse rental, equestrian and sport tourism. Afueras s/n. 50513 Santa Cruz de Moncayo. Phone 976 642 697 / 660 161 062 www.campoalegre.es

Girola Servicios Turísticos, S.C.

Guided Visits in Tarazona and Moncayo. Management and Assistance in Fairs. C/ Fueros de Aragón, 56. 1º Dcha. 50500 Tarazona Phone 652 65 50 10

Nataven

www.girola.net

Segway rides along Moncayo, Bardenas, Sotos de Ebro and so on. 50500 Tarazona, Phone 629 425 577 www.nataven.es

Fundación Tarazona Monumental

Guided Visits. Pza España, 8. 50500 Tarazona www.tarazonamonumental.es

El Acebo de Moncayo

Cultural and Nature Workshop. C/ San Miguel,16 50583 Trasmoz Phone 976 198 819 / 651 148 069

ARANDA /JALÓN / JILOCA

A.D. Ecuestre Doña Martina Occasional horse riding courses. Valparaíso, s/n

Phone 976 881 532

Augusta Golf

Monastery of Piedra Road, km 4, 50300 Calatayud Phone 976 891 900 www.augustagolfcalatayud.com

Jalón Activo

Climbing, hiking speleology, canoeing, mountain biking and archery: individuals and groups. Morata de Jalón Hostel, 50176 Morata de Jalón Phone 699 941 185 / 699 574 059 www.jalonactivo.com

" Centro Ecuestre Monasterio de Piedra

Occasional Horse jumping and riding. Monasterio de Piedra, s/n

Monasterio de Piedra, s 50210 Nuévalos Phone 976 848 727

CARIÑENA / DAROCA / BELCHITE

Multiaventura Sierra Algairén Individuals and companies. Quads, bicycle, paint-ball and orienteering games, local products and exhibitions. C/ Escuelas s/n. 50409 Cosuenda Phone 687 92 53 35 / 687 925 334 www.multiaventuralgairen.es

Asociación Daroguías

Guided Visits. Hiladores Bajos, 16 50360 Daroca Phone 976 80 01 29

Fuenverde Rutas

Cortes de Aragón, 7. 50142 Fuendetodos Phone 669 094 303 www.fuendeverde.fuendetodos.org

OWER EBRO

Perca-Bass

Boat rental with or without guide, tourist apartment rental. C/ La Perca 7 (Poblado de Pescadores) 50700 Caspe Phone 976 631 151 / 669 828 878 www.percabass.com

Piratas del Ebro (Pirates of the Ebro)

Windsurf, sailing, roller-skating, sailboating, kayaking rental and courses.

50700 Caspe Phone 699 38 99 38 / 620 45 23 28 www.piratasdelebro.com/

Lake Caspe Aventura

Fishing, nautical sports, (sailboat rental, windsurf boards, kayaking, water-skiing, bus-ski, wake board), mountain biking, gorge walking, climbing, crossing. Isabel la Católica, 24 bajos 50700 Caspe Phone 608 16 12 61 / 660 162 976 www.lakecaspeaventura.com

Ľauca

Ornithologist Routes, nature interpretation of the area. Multilingual Guides. C/ Goya 50750 Pina de Ebro Phone 976 165 969 www.qrupolauca.com

Planaventura

Companies, stag parties, groups. Horse riding, hiking, archery, paintball and quads. Paraje Pinares, 3 dpdo 50770 Quinto Phone 636 47 09 01 www.planaventura.com

Centro Hípico Cabezos del Prado

Walks and courses. Quinto-Codo Road, Km 3 50770 Quinto Phone 630 424 812 /699 752 998 www.centrohipicocabezosdelprado.com

CENTRAL EBRO

Ebronautas

Educational and recreational activities on the Ebro: canoeing, catarafts, walks, crossings, dramatised visits. Environmental Consulting and education. Pza España, 8 50638 Cabañas de Ebro Phone 654 898 400 www.ebromautas.com

Cuarte Ecuestre

Horse riding courses. La Vall D'onde, s/n 50410 Cuarte de Huerva Phone 610 553 116

Ribera Centro Ecuestre

Dressage and horse riding courses, adapted horse riding. C/ Mejana de la Noria s/n 50730 El Burgo de Ebro Phone 639 964 040 / 696 022 939

Yeguada (Stud) San Antonio

Horse riding Courses, excursions and walks. C° del Río, s/n 50430 María de Huerva Phone 976 124 314 / 607 874 034 www.yeguadasanantonio.com

Centro Ecuestre La Alfranca

Horse riding courses, dressage, excursions on horse, evening outings, visits to the wetlands with schoolchildren. Avda. Palafox, 55 50195 Pastriz Phone 976 583 151 / 656 836 526

Golf Los Lagos

Camino de Vinales s/n 50298 Pinseque Phone 976 617 613 / 976 617 614 www.golfloslagos.com

Club de Campo Hípico Aragón

Horse riding routes with horse and equestrian championships courses. Las Fuentes, s/n 50180 Utebo Phone 976 445 125 / 629 729 393 Utebo. www.yeguadaaragon.com

Zaratrekking

Hiking. Sta Teresa de Jesús 12, 1° A, 50006 Zaragoza Phone 976 56 20 49 www.zaratrekking.com

Club de Golf La Peñaza

Madrid Road Km. 307. (Air Base Turn off) 50080 Zaragoza Phone 976 34 28 00 / 976 54 19 07 www.golflapenaza.com

En Vuelo

Tourist flights all over Aragon and the province, aerotaxi service all over Spain, France and Portugal. Zaragoza Phone 976 396 157 / 630 971 111

www.envuelo.es

gusta Tierra



La Provincia